<b>AGENDA ITEM</b>	
<b>MEETING DATE</b>	June 21, 2017

# SOLANO COMMUNITY COLLEGE DISTRICT GOVERNING BOARD AGENDA ITEM

TO:	Members of the Gove	erning Board					
SUBJECT:	PACIFIC GAS AND ELECTRIC FOR VALLEJO AUTOMOTIVE TECHNOLOGY BUILDING PROJECT						
REQUESTED ACTION:							
☐ Information OR ☐ Consent OR	⊠Approval ⊠Non-Consent						
for the Automotive Technol (PG&E) requests utility imp pass through or are located site.  CONTINUED ON THE NEXT STUDENT SUCCESS IMP  Help our students ach Basic skills education Workforce developmed Transfer-level education	ogy Building Project at rovements and service on District-owned parce on District-owned parce are are also as a service of the property of the	et award to Clark/ Sullivan Construction, Inc. Vallejo. Pacific Gas and Electric Company easements for gas and electric utilities which els at the Vallejo Center at Ascot and Turner rofessional and personal goals					
Ed. Code: Board Police	ey: 3225; 3520	Estimated Fiscal Impact: None					
SUPERINTENDENT'S RECO	MMENDATION:						
Lucky Lofton Executive Bonds M PRESENTER'S N 4000 Suisun Valle	Anager NAME  V Road						
Fairfield, CA 94  ADDRESS	534	Dr. Celia Esposito-Noy, Ed.D.					
(707) 942 795	· <del>c</del>	Superintendent-President					
(707) 863-785 TELEPHONE NU							
Yulian Ligios							
Finance & Adminis		June 9, 2017					
VICE PRESIDENT A		DATE APPROVED BY SUPERINTENDENT-PRESIDENT					
June 9, 2017							
DATE SUBMITT							

SUPERINTENDENT-PRESIDENT

AGENDA ITEM	
<b>MEETING DATE</b>	June 21, 2017

# SOLANO COMMUNITY COLLEGE DISTRICT GOVERNING BOARD AGENDA ITEM

TO: Members of the Governing Board

SUBJECT: GAS EASEMENT AND ELECTRIC EASEMENTS TO

PACIFIC GAS & ELECTRIC FOR VALLEJO

AUTOMOTIVE TECHNOLOGY BUILDING PROJECT

## **SUMMARY:**

#### CONTINUED FROM THE PREVIOUS PAGE

Board approval is requested for approval of two utility improvement and service easements to Pacific Gas and Electric Company per attached legal descriptions and plot maps prepared by PG&E Land Services.

The easement legal descriptions and plot maps are available online at: http://www.solano.edu/measureq/planning.php.

RECORDING REQUESTED BY AND RETURN TO:  PACIFIC GAS AND ELECTRIC COMPANY  Land Services Office 245 Market Street San Francisco, Ca 94105  Mail Code: N01A  Attn: Thomas Chin	
Location: City/Uninc	
Signature of declarant or agent determining tax	(SPACE ABOVE FOR RECORDER'S LISE ONLY)

1

SOLANO COMMUNITY COLLEGE DISTRICT,

hereinafter called Grantor, hereby grants to PACIFIC GAS AND ELECTRIC COMPANY, a California corporation, hereinafter called Grantee, the right from time to time to construct, reconstruct, install, inspect, maintain, replace, remove, and use facilities of the type hereinafter specified, together

EASEMENT DEED

with a right of way therefor, within the easement area as hereinafter set forth, and also ingress thereto and egress therefrom, over and across the lands of Grantor situate in the City of Vallejo, County of

Solano, State of California, described as follows:

(APN 0183-080-020)

LD# 2403-03-1857

Distribution Essent (Dec 11/15)

The parcel of land described and designated Parcel C in the deed from Northgate Marketplace, LLC to Solano Community College District dated February 18, 2015 and recorded as Document No. 2015–015342, Solano County Records.

Said facilities and easement area are described as follows:

One or more underground pipes with suitable service pipes and connections, as Grantee deems necessary, for the conveyance of gas to be installed within the parcel of land outlined by heavy dashed lines upon the print of Grantee's Drawing No. 31286197-1 attached hereto and made a part hereof.

Grantor further grants to Grantee the right, from time to time, to trim or to cut down any and all trees and brush now or hereafter within said easement area, and shall have the further right, from time to time, to trim and cut down trees and brush along each side of said easement area which now or hereafter in the opinion of Grantee may interfere with or be a hazard to the facilities installed hereunder, or as Grantee deems necessary to comply with applicable state or federal regulations.

Grantor shall not erect or construct any building or other structure or drill or operate any well within said easement area.

The	legal	description	herein,	or t	he	map	attached	hereto	, defining	the	location	of	this	utility
distr	ibution	easement,	was pre	parec	d by	y Gra	ntee purs	uant to	Section 8	3730	(c) of the	e B	usines	s and
Profe	essions	Code.												

The provisions hereof shall inure to the benefit of parties hereto.	f and bind the successors and assigns of the respective
Dated:,	
	SOLANO COMMUNITY COLLEGE DISTRICT,
	By Name Title
	By Name Title

Distribution Easement Rev. (11/15)

Attach to LD # 2403-03-1857

The Area and Division: Area 7, North Bay Division

Land Service Office: Concord RMC Operating Department: Gas Distribution

USGS location MDB&M and T3N, R3W, NE 1/4 of SE 1/4 of Sec 05

FERC License Number(s): N/A

PG&E Drawing Number(s): 31286197-1

PLAT NO.: 2843-H3

LD of any affected documents: N/A

LD of any Cross-referenced documents: LD# 2404-03-0135

TYPE OF INTEREST: 05,53 SBE Parcel Number: N/A

(For Quitclaims, % being quitclaimed): N/A Order # or PM #: PM# 31286197 Ops 0210

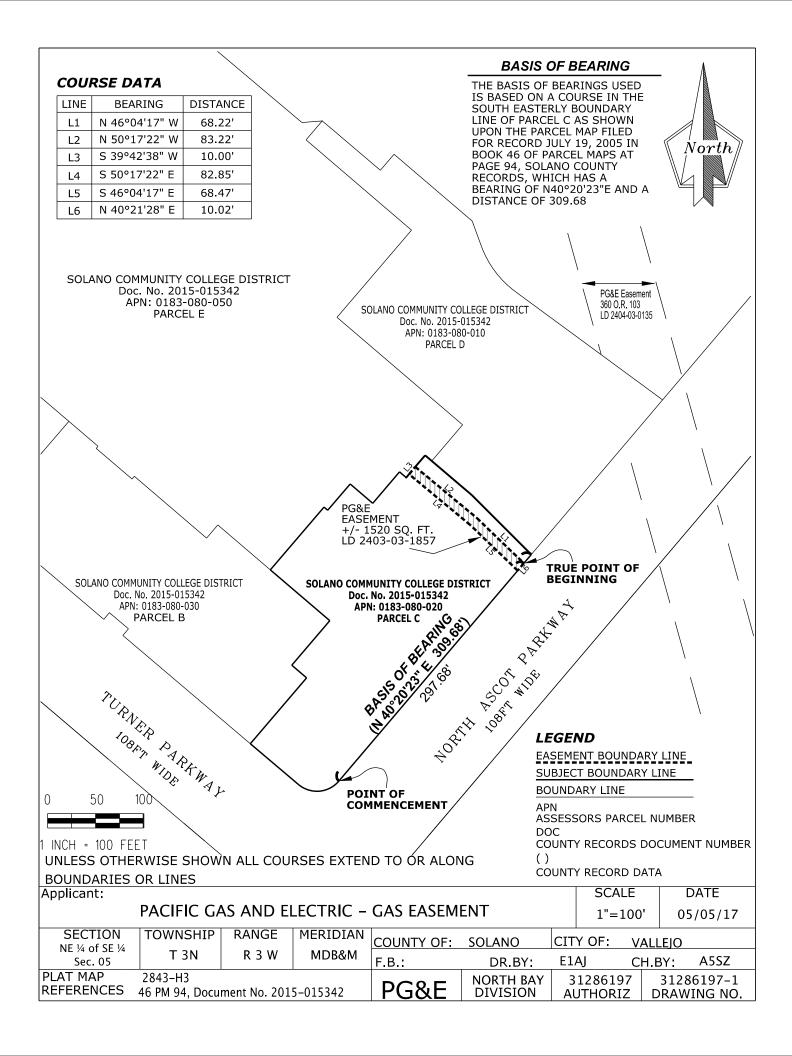
JCN: N/A County: Solano

Utility Notice Numbers: N/A

851 Approval Application No. N/A Decision N/A

Prepared By: E1AJ Checked By: A5SZ

A notary public or other officer completing this cert	ificate verifies only the identity of the individual who
	ched, and not the truthfulness, accuracy, or validity of
State of California County of)	
On, before me,	
who proved to me on the basis of satisfactory evidence to be to instrument and acknowledged to me that he/she/they executed by his/her/their signature(s) on the instrument the person(s) executed the instrument.	d the same in his/her/their authorized capacity(ies), and that
I certify under PENALTY OF PERJURY under the laws of tand correct.	the State of California that the foregoing paragraph is true
WITNESS my hand and official seal.	
Signature of Notary Public	_ (Seal)
CAPACITY CLAIMED BY SIGNER	
[ ] Individual(s) signing for oneself/themselves	
[ ] Corporate Officer(s) of the above named corporation(s)	
[ ] Trustee(s) of the above named Trust(s)	
[ ] Partner(s) of the above named Partnership(s)	
[ ] Attorney(s)-in-Fact of the above named Principal(s)	
[ ] Other	



RECORDING REQUESTED BY AND RETURN TO:
PACIFIC GAS AND ELECTRIC COMPANY Land Services Office 245 Market Street San Francisco, Ca 94105 Mail Code: N01A Attn: Thomas Chin
Location: City/Uninc
Signature of declarant or agent determining tax

LD# 2403-03-1856

**EASEMENT DEED** 

### SOLANO COMMUNITY COLLEGE DISTRICT,

hereinafter called Grantor, hereby grants to PACIFIC GAS AND ELECTRIC COMPANY, a California corporation, hereinafter called Grantee, the right from time to time to construct, reconstruct, install, inspect, maintain, replace, remove, and use facilities of the type hereinafter specified, together with a right of way therefor, within the easement area as hereinafter set forth, and also ingress thereto and egress therefrom, over and across the lands of Grantor situate in the City of Vallejo, County of Solano, State of California, described as follows:

(APN 0183-080-010 and 0183-080-050)

The parcels of land described and designated Parcel D and Parcel E in the deed from Northgate Marketplace, LLC to Solano Community College District dated February 18, 2015 and recorded as Document No. 2015–015342, Solano County Records.

Said facilities and easement area are described as follows:

Such underground conduits, pipes, manholes, service boxes, wires, cables, and electrical conductors; aboveground marker posts, risers, and service pedestals; underground and aboveground switches, fuses, terminals, and transformers with associated concrete pads; and fixtures and appurtenances necessary to any and all thereof, as Grantee deems necessary for the distribution of electric energy and communication purposes located within the strip of land outlined by heavy dashed lines on the prints of Grantee's Drawing No. 31274551 - 1 and Drawing No. 31274551 - 2 attached hereto and made a part hereof.

Grantor further grants to Grantee the right, from time to time, to trim or to cut down any and all trees and brush now or hereafter within said easement area, and shall have the further right, from time to time, to trim and cut down trees and brush along each side of said easement area which now or hereafter in the opinion of Grantee may interfere with or be a hazard to the facilities installed hereunder, or as Grantee deems necessary to comply with applicable state or federal regulations.

Grantor shall not erect or construct any building or other structure or drill or operate any well within said easement area.

Grantor further grants to Grantee the right to assign to another public utility as defined in Section 216 of the California Public Utilities Code the right to install, inspect, maintain, replace, remove and use communications facilities within said easement area (including ingress thereto and egress therefrom).

The legal description herein, or the map attached hereto, defining the location of this utility distribution easement, was prepared by Grantee pursuant to Section 8730 (c) of the Business and Professions Code.

The provisions hereof shall inure to the benefit of parties hereto.	f and bind the successors and assigns of the respective
Dated:,	
	SOLANO COMMUNITY COLLEGE DISTRICT,
	By Name Title
	By Name

Title

Distribution Easement Rev. (11/15)

Attach to LD # 2403-03-1856

The Area and Division: Area 7, North Bay Division

Land Service Office: Concord RMC

Operating Department: Electrical Distribution

USGS location MDB&M and T3N, R3W, NE 1/4 of SE 1/4 of Sec 05

FERC License Number(s): N/A

PG&E Drawing Number(s): 31274551-1 & 31274551-2

PLAT NO.: PP4020

LD of any affected documents: N/A

LD of any Cross-referenced documents: LD# 2404-03-0135

TYPE OF INTEREST: 04,06,43

SBE Parcel Number: N/A

(For Quitclaims, % being quitclaimed): N/A Order # or PM #: PM# 31274551 Ops 0070

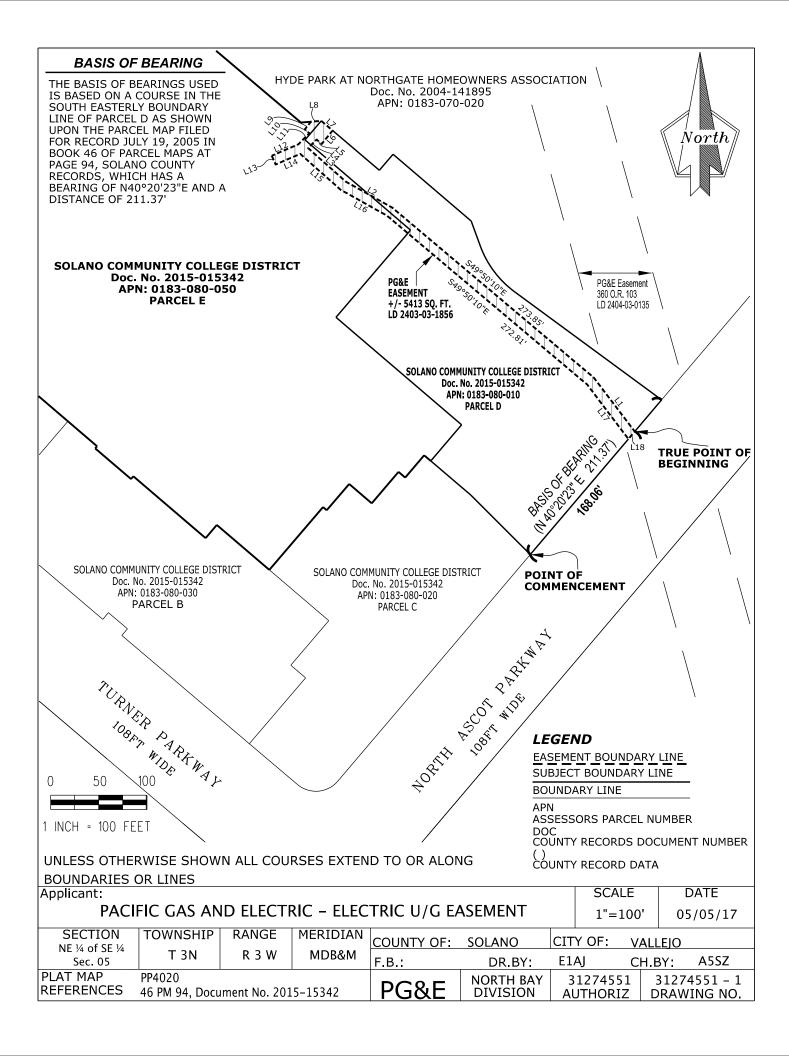
JCN: N/A County: Solano

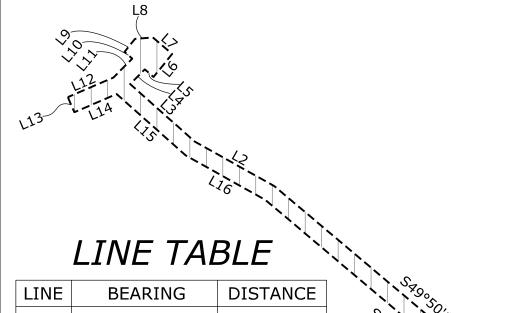
Utility Notice Numbers: N/A

851 Approval Application No. N/A Decision N/A

Prepared By: E1AJ Checked By: A5SZ

	ficate verifies only the identity of the individual who hed, and not the truthfulness, accuracy, or validity of
State of California County of)	
On, before me,	
personally appeared	
who proved to me on the basis of satisfactory evidence to be to instrument and acknowledged to me that he/she/they executed by his/her/their signature(s) on the instrument the person(s), executed the instrument.	the same in his/her/their authorized capacity(ies), and that
I certify under PENALTY OF PERJURY under the laws of t and correct.	he State of California that the foregoing paragraph is true
WITNESS my hand and official seal.	
Signature of Notary Public	_ (Seal)
CAPACITY CLAIMED BY SIGNER	
[ ] Individual(s) signing for oneself/themselves	
[ ] Corporate Officer(s) of the above named corporation(s)	
[ ] Trustee(s) of the above named Trust(s)	
[ ] Partner(s) of the above named Partnership(s)	
[ ] Attorney(s)-in-Fact of the above named Principal(s)	
[ ] Other	





LINE	BEARING	DISTANCE
L1	N 37°06'42" W	69.30'
L2	N 60°45'19" W	55.55'
L3	N 48°18'41" W	52.43'
L4	N 44°50'03" E	12.57'
L5	S 49°14'40" E	7.04'
L6	N 38°59'10" E	18.00'
L7	N 49°39'37" W	15.49'
L8	S 85°20'23" W	10.76'
L9	S 38°59'10" W	10.21'
L10	S 49°14'40" E	6.22'
L11	S 44°50'03" W	16.17'
L12	S 66°43'07" W	30.17'
L13	S 23°16'53" E	10.00'
L14	N 66°43'07" E	27.95'
L15	S 48°18'41" E	55.07'
L16	S 60°45'19" E	55.62'
L17	S 37°06'42" E	70.97'
L18	N 40°20'23" E	10.24'

Applicant:							SCALE		DATE
PACIFIC GAS AND ELECTRIC - ELECTRIC U/G EASEMENT							NTS		5/05/17
SECTION NE ¼ of SE ¼	TOWNSHIP	RANGE		COUNTY OF:	SOLANO	CITY (	OF: VA	LLEJO	
Sec. 05	T 3N	R 3 W	MDB&M	F.B.:	DR.BY:	E1AJ	CH	I.BY:	A5SZ
				PG&E	NORTH BAY DIVISION		74551 HORIZ	_	4551 – 2 /ING NO.