AGENDA ITEM MEETING DATE August 19, 2020

SOLANO COMMUNITY COLLEGE DISTRICT GOVERNING BOARD AGENDA ITEM

TO:	Members of the Governing Board
SUBJECT:	APPROVAL OF NEW LEASE AGREEMENT TO SOLANO COUNTY FOR NUT TREE AIRPORT AERONAUTICS PROGRAM HANGER
REQUESTED ACTION:InformationORConsentOR	⊠Approval ⊠Non-Consent

SUMMARY:

Board approval is requested for a new long-term land lease at the Vacaville Nut Tree Airport. The initial term of the lease is for 30 years, with a 10-year extension upon request by the District. The land area will increase from approximately 22,500 sq. ft. to 45,875 sq. ft. which will allow the District to expand the parking lot for students and associated airplane tie down area.

Construction work for parking and sewer improvements by the District are required to be complete in three years. The Nut Tree Airport will take over maintenance responsibility for sewage lines and pumps upon completion of installation.

The Board of Trustees may terminate the agreement in any future year at their discretion.

STUDENT SUCCESS IMPACT:

Help our	students achieve their education	al, professional and personal	l goals			
Basic skills education						
Workfor	ce development and training					
	-level education					
	ecessary documentation for com	pleted construction				
Ed. Code:	Board Policy:	Estimated Fiscal Impact:	\$42,277/Year Gen. Funds			
SUPERINTEND	ENT'S RECOMMENDATION:	⊠ APPROVAL □ NOT REQUIRE	DISAPPROVAL			
	Lucky Lofton					
Exe	ecutive Bonds Manager	_				
	ESENTER'S NAME					
	00 Suisun Valley Road					
l	Fairfield, CA 94534					
	ADDRESS		osito-Noy, Ed.D.			
	(707) 863-7855	Superinte	endent-President			
TEI	LEPHONE NUMBER	-				
1.51	Robert V. Diamond					
Vice Presid	ent, Finance & Administration	Augu	ust 19, 2020			
VICE P	RESIDENT APPROVAL		PPROVED BY IDENT-PRESIDENT			
	August 7, 2020					
DA	TE SUBMITTED TO	-				
SUPERI	NTENDENT-PRESIDENT					

COUNTY OF SOLANO GROUND LEASE AGREEMENT

This Ground Lease Agreement ("Agreement") is entered into on August 25, 2020 (the "Effective Date") between the County of Solano, a political subdivision of the State of California, (the "County"), and Solano County Community College, a California public community college, ("Lessee"), for the use of a portion of real property located at the Nut Tree Airport, Vacaville, CA.

Recitals

- A. County owns the Nut Tree Airport ("Airport") which includes the real property identified as Assessor's Parcel Number 0129-240-090 and 0129-240-020, as described in **ExhibitA**.
- B. Lessee desires to lease property (the "Property") from County for aircraft hangar development, aeronautical use, and related educational purposes, pursuant to the terms and conditions of this Agreement.
- C. Lessee currently leases a portion of the Property for aeronautical use and owns existing improvements including a hangar building and appurtenances, a vehicle parking lot, and paved apron space.
- D. Lessee desires to construct additional improvements including additional vehicle parking and a new sewer line and connection to the Airport's sewer system.

NOW, THEREFORE, the undersigned parties agree as follows:

1) <u>PROPERTY.</u> Lessee leases from County the Property which is 45,875 square feet, as described and identified in **Exhibit A** (Legal Description and Plat Map) and incorporated into this Agreement.

2) <u>TERM.</u> The initial term of this Agreement (the "Term") shall be 30 years, with one ten (10) year extension available to Lessee at its election. Lessee shall notify the County no less than 60 days prior to the conclusion of a lease interval if Lessee desires to exercise its option to extend the lease for an additional ten-year term. The Agreement shall commence upon the Effective Date and terminate no later than August 24, 2050 (the "Expiration Date").

Upon 120 days written notice to County prior to termination of this Agreement, Lessee has the option to extend this Agreement for one additional 10-year term ending August 24, 2060 subject to all terms and conditions of this Agreement. Prior to extension of this Agreement by County, County and Lessee shall reevaluate the market ground lease rental rate. Under no circumstance shall the lease rental rate be decreased. Other comparable hangars located on the Nut Tree Airport and their associated ground lease rental rates shall be used as a basis for determining if an increase in the ground lease rental rate covered by this Agreement is warranted. Any increase in the ground lease rental rate shall not exceed five percent (5%) over the current rental rate required by this Agreement for the Property.

A. The parties acknowledge and agree that Lessee is the current lessee of the Property, with tenancy terminating on April 30, 2021. The parties agree and acknowledge that upon execution of this Agreement, any and all prior agreements affecting interests in the Property are terminated. Any conflict or disagreement between the provisions of any prior agreement and this Agreement shall be resolved under the terms of this Agreement.

3) <u>AGREEMENT NOT TRANSFERABLE.</u> This Agreement is personal to Lessee only and may be assigned with written consent of the County; however, may only be assigned with concurrent sale, or transfer of ownership, of Lessee's hangar building and appurtenances. Assignment of this Agreement or the rights granted by this Agreement shall be void and of no force without the express written consent of County. Lessee may sublet all or any part of the Lessee's hangar, provided sublease is in accordance with airport rules and regulations, with prior written consent of County; however, Lessee may not sublet the underlying ground lease of this Agreement. County shall not unreasonably withhold consent of any Agreement assignment, of any sublet of all or a portion of the Lessee's hangar to a qualified lease agreement assignee or sub-lessee, respectively.

4) PROPERTY USE.

- A. Lessee shall use the Property for aeronautical purposes only. Use of the Property shall be for aircraft storage, maintenance, repair and restoration, and other aeronautical activities to include aircraft display.
- B. Lessee understands and agrees that any rights granted pursuant to this Agreement are subordinate to the County's grant assurance obligations to the Federal Aviation Administration (FAA) now in effect, or promulgated in the future, and that all rights of Lessee to develop and use the Property granted pursuant to this Agreement, are subordinate to all FAA Grant Assurances and Obligations.
- C. Lessee agrees to comply with rules, regulations, and other requirements of the FAA or any successor federal regulatory agency; and Airport rules and regulations adopted by the County, the State of California, and the FAA, applicable to all users of the Airport.

5) <u>RENT PAYMENTS.</u>

A. Lessee shall pay the County as consideration for its use of the Property, the sum of fortytwo thousand two hundred seventy-seven dollars and four cents (\$42,277.04) per year (\$1.06 Per Square Foot Per Year) (the "Rent"), with the first payment due on or before the Effective Date of this Agreement. Lessee agrees to pay all Rent due to County during the Term, without any offset or deduction whatsoever, for the nonpayment of which County shall be entitled to exercise all such rights and remedies as are provided for in the case of the nonpayment of Rent. Lessee agrees to pay such Rent to County at the following address, or such other address as the County may from time to time designate: Solano Comm. Coll./Nut Tree Ground Lease Agmt. August 25, 2020 3 of 23

> County of Solano Nut Tree Airport 301 County Airport Road, Suite 205 Vacaville CA 95688 Attention: Airport Manager

- B. Rent payments shall be due and payable annually in advance, on the first day of the month that corresponds with the Effective Date. In addition to the rent, Lessee shall pay County if, and when due, any sales, use or other taxes or assessments, including possessory interest taxes, which may be assessed or due by reason of this Agreement or Lessee's use of the Property.
- C. Commencing with the 2nd annual Rent payment following the Effective Date, and annually thereafter, the annual Rent payment shall be increased by three percent (3%) of the Rent in effect for the previous year.

6) <u>DELINQUENT RENT.</u> Lessee acknowledges that County incurs collection and administrative costs associated with pursuing delinquent Rent payments. County and Lessee agree that if payment of the Rent for any year is not post-marked or hand-delivered by the County by 5:00 p.m. on the fifteenth (15th) day of the month due, Lessee shall pay a late charge equal to five percent (5%) of such overdue amount, which shall be due and payable at the time the Rent is paid. If the late charge is not paid in a timely fashion, the amount owed will be added to the succeeding year's Rent. Acceptance of such late charge by County shall in no event constitute a waiver of Lessee's default with respect to such overdue amount, nor prevent County from exercising any of the other rights and remedies granted hereunder.

7) <u>UTILITIES.</u> Lessee shall be responsible for and shall pay for all charges for utility services furnished to the Property during the Term and shall arrange for such services directly with the furnishing utility agency. Lessee is responsible for all utility connections, improvements, repairs or services provided to the Property in all respects. County is under no obligation to provide new, or extend existing, utility lines for services to the Property nor to undertake or bear any expense for any improvements to the Property. Lessee shall have the right to run utilities to the Property in order to service the Property provided that in doing so, Lessee shall not interfere with County's, or other permitted parties' uses of adjacent properties.

The parties acknowledge and agree that the Property requires the construction of a new sewer service line in accordance with Section 9 of this Agreement, to be connected to the sewer lines on the Airport and near the Property. Delays in sewer construction shall not affect any rights held by the parties under this Agreement.

8) <u>CONDITION OF PROPERTY</u>. Lessee acknowledges and agrees that Lessee is accepting the Property in an "AS-IS" condition and that the County has not agreed to undertake or provide any improvements to the Property for Lessee.

A. County agrees to take ownership, maintenance, and control of the new sewer line following construction by Lessee. A lift station may need to be installed in the sewer line for successful installation of the sewer line. County agrees to maintain the lift station, should one be installed. All other improvements and fixtures on the Property shall continue to be owned, operated, and maintained by the Lessee until the termination or expiration of this Agreement.

B. Lessee agrees to construct a parking lot, on the Property, at Lessee's sole expense, sufficient to meet the current and projected needs of the Lessee. Lessee shall be the owner and operator of any parking lots constructed on the Property during the tenancy.

9) <u>TIMELY INSTALLATION AND OPERATION.</u>

- A. Construction of parking lot and sewer line improvements shall commence as soon as feasibly possible, no later than August 25, 2023 ("Commencement Date") unless otherwise extended by mutual agreement of both parties. These Property improvements, including site improvements, shall be completed within 12 months of construction commencing, unless otherwise extended by mutual agreement by both parties. County agrees to reasonably extend the construction period so long as Lessee presents a reasonable basis for its request for extension. Failure to commence or complete the improvements by the dates required by this section shall constitute Default of this Agreement subject to section 28 of this Agreement.
- B. All of the parking lot and sewer line improvements to be installed shall be installed at Lessee's sole cost and expense and in good and workmanlike manner by a licensed contractor and in accordance with building, fire, health and safety codes; and appropriate electrical, mechanical and structural plans and specifications to be reviewed by County, and in accordance with and utilizing City of Vacaville Engineering Design standards for parking lot pavement sections, and with City of Vacaville sewer line construction standards and specifications. Improvements shall be consistent with the Site Plan identified in Exhibit B.

10) MAINTENANCE.

- A. Lessee is obligated to maintain the Property and the improvements on the Property, including, but not limited to, buildings, fixtures, and landscaping in a professional, clean and attractive condition at all times. Failure to do so after providing notice and reasonable opportunity to cure to Lessee as set forth in section 28 of this Agreement will result in Lessee being in default of this Agreement subject to termination by County subject to provisions of section 29 of this Agreement.
- B. In the event of a public necessity that County performs maintenance or repairs, which this Agreement requires Lessee to perform but which Lessee fails to perform, following notice by County and reasonable opportunity for Lessee to cure as provided for by section 28 of this Agreement, Lessee shall reimburse the County within fifteen (15) days after receipt of an invoice from County for the cost of such maintenance or repair plus an amount equal to fifteen percent (15%) of such costs in order to reimburse County for administration and overhead.
- C. County agrees to assume the cost of and responsibility for maintenance and repair of taxiway improvements constructed by Lessee that are not located on the leased Property and that will serve as a common through taxiway to and from adjacent future hangar development areas. Responsibility by the County for repair and maintenance costs shall commence upon written acceptance by the County of the taxiway improvements following construction.
- 11) <u>REPAIRS</u>. With the exception of negligence by the County resulting in damage to the Property, the County shall not be responsible for or obligated to make any repairs to the Property during the Term of this Agreement. Lessee covenants and agrees, at its own cost and expense during the Term, to repair any damage to the Property caused by

Lessee, its agents, or contractors and maintain the Property in good condition and repair.

12) <u>ALTERATIONS.</u> Lessee shall not make or permit any other person to make alterations to the Property outside of the scope of this Agreement without the prior written consent of County. Further, Lessee shall not make or permit any other person to make alterations to the Airport including the area adjacent to or in proximity to the Property and hangar building without the prior written consent of County.

13) <u>FAILURE TO OBTAIN PERMITS.</u> Lessee represents that Lessee has obtained or will apply for and obtain all of the necessary construction permits and/or governmental approvals for Lessee's development and improvement of the Property. Issuance of all required permits and governmental approvals is a precondition of this Agreement. Execution of this Agreement in no way constitutes approval by any County or City department with permitting authority over Lessee's activities. If Lessee has not, as yet, obtained such permits and/or approvals, Lessee will have the option to terminate this Agreement because of the denial by the appropriate government agency of any necessary construction permits and/or approvals. Such option must be exercised, if at all, by Lessee's delivery to County of written notice of such terminate thirty (30) days after County receives written notice of Lessee's intent to terminate under this provision and neither County nor Lessee shall have any further rights, obligations, duties or liabilities to each other, except to the extent same accrued prior to the date of termination.

14) <u>PERFORMANCE BOND.</u> Lessee shall furnish to County a performance bond as described below prior to commencement of development and construction activities on the Property, and promptly after Lessee has complied with section 13 of this Agreement. The bond shall be issued by a surety company licensed to do business in the State of California and be acceptable to the County in an amount not less than the amount of the construction cost for the development of the Property and shall remain in effect until the entire cost of Property development is paid in full and the new improvements have been insured as provided in this Agreement. The bond shall have the following provisions:

- A. That it is conditioned to secure the completion of the proposed construction, free from all liens and claims of contractors, Subcontractors, mechanics, laborers and materialmen for 36 months after commencement of construction.
- B. That the construction work shall be completed by Lessee, the general contractor or, on their default, the surety company.
- C. That in default of such completion of payment, such part of the amount of the bond as shall be required to complete the work shall be paid to County as liquidated and agreed damages for the nonperformance of Lessee's agreements, it being agreed that the exact amount of County's damages is difficult and impractical to ascertain.
- D. That the surety company will defend and indemnify County against all loss, cost, damage, expense and liability arising out of or connected with the work of improvement.

15) <u>PROTECTION OF COUNTY AGAINST COST OR CLAIM.</u> Lessee shall pay or cause to be paid the total cost and expense of any and all work of improvement on the Property, as that phrase is defined in the Mechanic's Lien Law in effect in the State of California when the work begins. Lessee shall not suffer or permit to be enforced against the Property any mechanic's, materialmen, contractor's or subcontractor's lien arising from any work of improvement however occurring. Lessee may post a bond against such lien and dispute the validity of the lien. Lessee will defend and indemnify County against all liability and loss of any type arising out of work performed on the Property together with reasonable attorney's fees and all costs and expenses incurred by County in negotiating, settling, defending or otherwise protecting against such claims.

16) <u>ACCESS BY LESSEE.</u> For the entire term of this Agreement, Lessee and its agents and contractors shall have access to the Property.

17) <u>ACCESS BY COUNTY</u>. Lessee agrees to accommodate access to the Property and hangar by the County and City of Vacaville officials with prior request of no less than ten (10) days for the purpose of periodic fire and safety code inspections and compliance with the terms and conditions of this Agreement.

18) OWNERSHIP AND REMOVAL OF IMPROVEMENTS AT TERMINATION.

- A. <u>REMOVAL OF IMPROVEMENTS BY LESSEE</u>. Lessee may remove all fixtures and improvements from the Property at expiration of the Term. Removal of all fixtures and improvements shall be at the sole expense of Lessee. Lessee shall notify the County 180 days prior to expiration of the Term that Lessee will be removing all fixtures and improvements from the Property. Lessee shall remove any and all fixtures and improvements from the Property within 120 days following expiration of the Term.
- B. <u>LESSEE OFFER OF IMPROVEMENTS TO COUNTY</u>. If Lessee desires not to remove the fixtures and improvements from the Property, Lessee may offer the fixtures and improvements to the County, without condition and at no cost to the County, for the County to own. Lessee shall notify the County 180 days prior to expiration of the Term that Lessee is offering the fixtures and improvements to the County. At the sole discretion of the County, the County may elect to accept or reject the offer subject to the following terms:
 - 1. If County elects to accept the offer to own the fixtures and improvements, the improvements shall be free from all security interest(s) and claims granted to Lessee's lender(s), be free and clear of all claims to or against Lessee's lenders by Lessee or any third person, and Lessee shall defend and indemnify County against all liability and loss arising from such claims. Notice by the County regarding the County acceptance of the offer will be provided to Lessee within 60 days prior to the expiration of the Term. If the County, at its sole discretion and as owner of the fixtures and improvements, elects to lease the fixtures and improvements, the Lessee will have a Right of First Refusal to lease from the County the fixtures and improvements under terms and conditions acceptable to the County; or
 - 2. If County elects to reject the offer to own the fixtures and improvements, the Lessee shall remove any and all fixtures and improvements from the Property within 120 days following expiration of the Term. Notice by the County regarding County

rejection of the offer will be provided to Lessee within 60 days prior to the expiration of the Term. Within thirty 30 days after such notice, Lessee shall deposit with County as depository, as security for compliance with the notice, a performance bond in the amount of the highest of three estimates of the cost of removing any and all fixtures and improvements given by licensed demolition contractors.

C. <u>CONDITION OF PROPERTY UPON REMOVAL OF IMPROVEMENTS</u>. The duty of the Lessee imposed by this section includes, but is not limited to, the duty of Lessee to demolish and remove all buildings and foundations and footings, all base and subgrade material, fill all excavations with native soil, disconnect, terminate and mark all utilities at grade, and return the Property and surface to grade with native grass, and leave the Property safe and free of all debris and hazards.

19) NONENCUMBRANCE OF FEE INTEREST.

- A. No encumbrance, whether deed of trust, mortgage or other instrument incurred by Lessee shall, nor shall Lessee have the power to, incur an encumbrance that will constitute in any way a lien or encumbrance on the fee of the Property or any interest of County in the Property.
- B. Encumbrances of the leasehold estate shall not merge with the fee estate in the Property merely because both estates have been acquired or become vested in the same person or entity.
- C. The mortgage and all rights acquired under it shall be subject to each and all of the covenants, restrictions and conditions of this Agreement and to all rights and interests of County except as otherwise provided in this Agreement.
- D. Lessee shall give County prior written notice of any such mortgage and shall accompany the notice with a true copy of the note and mortgage. The mortgage document shall contain provisions that all notices of default under the note and mortgage must be sent to County and Lessee, and that County shall have the right to cure any default of Lessee if Lessee fails to do so.
- 20) <u>INDEMNIFICATION.</u> Lessee indemnifies, agrees to defend and hold harmless County, its employees, agents and officers from and against any liability, damages, injuries, or claims for damages by reason of injury to any person or persons, including Lessee, or property of any kind whatsoever and to whomsoever belonging, including Lessee, arising from the operations and/or use of the Property, by Lessee, its agents, customers, business invitees and/or any persons acting on Lessee's behalf, except for those damages arising out of the negligence or willful misconduct of the County. Lessee shall defend, indemnify and save harmless County and all officers and employees, thereof, from all liability, suits or actions of every name, kind and description brought for or on account of injuries to or death of any person or damage to Property arising from or relating to Lessee's use of the Property. County shall indemnify Lessee from and against any liability for personal injury or property damage arising out of the negligence or willful misconduct of the County in connection with the Property.
 - County shall not be held responsible or liable for any subsurface soil conditions existing at, on, or under the Property on the Effective date of this Agreement, except to the extent arising out of the willful misconduct or negligence of County, its officers, agents, or employees. Notwithstanding anything to the contrary contained in this Agreement,

County and Lessee acknowledge that as a material inducement for County entering into this Agreement, County shall not be liable under any circumstances for punitive damages or consequential damages (including, without limitation, lost profits or customer losses of Lessee).

21) <u>DAMAGE TO PROPERTY OR PERSON.</u> County will not be liable for the following: (i) any loss or damage to property of Lessee, including the improvements, or of others located in or on the Property, by theft or otherwise, (ii) any injury or damage to persons or property within the Property resulting from fire, explosion, falling sheetrock, gas, electricity, water, rain, snow or leaks from any part of the Property, or from the pipes, appliances or plumbing works, street or subsurface, or from any other place or by dampness or by any other cause of whatsoever nature, (iii) any injury or damage caused by other Lessees or any person(s) in the Property, or by occupants of property adjacent to the Property or common areas, or by the public, or by the construction of any private, public or quasi-public work, or (iv) any latent defect in construction of the Property.

22) <u>INSURANCE.</u> Lessee shall, at its sole cost and expense, procure and maintain during the entire term of this Agreement public liability and property damage insurance in accordance with the requirements of **Exhibit C**, which is attached and incorporated into this Agreement. Proof of insurance shall be submitted to County prior to the Effective Date of the Term of this Agreement.

23) <u>HAZARD AND HAZARDOUS MATERIALS.</u> Hazardous materials are those substances listed in the Comprehensive Environmental Response, Compensation and Liability Act, 42, U.S.C. Section 9601, et seq. ("CERCLA") and the California Hazardous Waste Control Act, Health and Safety Code Section 25100 et. seq., or those which meet the toxicity, reactivity, corosivity or flammability criteria of the above regulations, as well as any other substance which poses a hazard to human health or to the environment.

Except as otherwise permitted in this Agreement, Lessee shall not use, create, store or allow any such substances on the Property provided, however, that Lessee may use within the Property leadacid batteries for emergency back-up power and small quantities of cleaning solvents, provided that such materials are used, transported, maintained and disposed of in full compliance with applicable environmental laws and regulation, and that no hazardous materials are released in or about the Property. In no case shall Lessee cause or allow the deposit or disposal of any such substance on the Property. Household products necessary for routine cleaning and maintenance of the Property may be kept on the Property in reasonable quantity.

Lessee agrees not to use or permit the use of the Property for any other purpose, or for any purpose which is illegal, dangerous to life, limb or property, or which, in County's reasonable opinion, creates a nuisance or which would increase the cost of insurance coverage with respect to the Property. In particular, no semiconductors or other electronic equipment containing polychlorinated biphenyls (PCB's) or other environmentally hazardous materials will either be used or stored in or around the Property, and no such materials will be used in any of the equipment operated by Lessee on the Property.

24) <u>POSSESSORY INTEREST</u>. Lessee understands and acknowledges that its interest may be subject to a possessory interest tax or property tax that may be levied on Lessee by the County of Solano pursuant to Section 107 of the Revenue & Taxation Code, Section 33673 of the Health and Safety Code, or other provision of state or local law. Lessee agrees to pay any such tax directly

to the County Tax Collector which is billed separately and directly to Lessee.

25) <u>NOTICES.</u> All notices required by this Agreement shall be in writing and given to the party as follows:

- Lessee: Solano Community College District 4000 Suisun Valley Road Fairfield, CA 94534 Attention: Lucky Lofton Executive Bonds and Facilities Manager
- County: County of Solano Nut Tree Airport 301 County Airport Road, Suite 205 Vacaville CA 95688 Attention: Airport Manager

Any notice or demand required to be given shall be made by certified or registered mail, return receipt requested, or reliable overnight courier. County or Lessee may from time to time designate any other address for this purpose by written notice to the other party.

26) <u>SEVERABILITY/WAIVER.</u> If any provision of this Agreement shall be determined to be invalid by any court of competent jurisdiction, the remaining portions of this Agreement shall remain in full force and effect. Waiver by either party of any of its rights under this Agreement must be in writing and shall not constitute awaiver of any other rights such party may have.

27) <u>AMENDMENT.</u> The terms of this Agreement may be amended only in a writing signed by County and Lessee.

28) <u>DEFAULT.</u> The occurrence of any of the following will constitute a default under this Agreement t by Lessee:

- A. Any failure by Lessee to pay, within thirty (30) days, following notice of nonpayment, Rent or to make any other payment required under this Agreement.
- B. Any failure by Lessee to observe and perform any other provision of this Agreement to be observed and performed by Lessee, where such failure continues for thirty (30) days after written notice by County to Lessee; provided, however, that if such default cannot be cured within thirty (30) days, Lessee shall not be deemed to be in default if Lessee commences to perform the cure and diligently pursues it to completion.

29) <u>TERMINATION OF AGREEMENT</u>. In the event of default by Lessee, County shall have the right immediately to terminate this Agreement and all rights of Lessee hereunder by giving written notice of no less than thirty (30) days to Lessee of such election by County. No act by County other than giving written notice to Lessee shall terminate this Agreement. This Agreement may be terminated by Lessee without further liability on thirty (30) days prior written notice as follows: (i) upon a default of any covenant, condition, or term hereof by County, which default is not cured within sixty

(60) days of receipt of written notice of default; or (ii) for non-appropriation of funds: if funds have not been appropriated or allocated for the payments contemplated under this Agreement, then Lessee will not be obligated to pay the balance remaining beyond the fiscal period for which funds have been appropriated or allocated.

30) <u>SUCCESSORS APPLICABLE LAW.</u> This Agreement shall be binding on and inure to the benefit of the successors and permitted assignees of the respective parties. The laws of the State of California shall govern this Agreement.

31) <u>DAMAGE.</u> If the Property or improvements are damaged, destroyed or condemned, Lessee may elect to terminate this Agreement as of the date of the damage, destruction or condemnation by giving notice to County no more than forty-five (45) days following the date of such damage, destruction or condemnation. If Lessee chooses not to terminate this Agreement, the Rent shall be reduced or abated in proportion to the actual reduction or abatement of use of the Property.

32) <u>RECORDATION</u>. Lessee agrees not to record this Agreement or any memorandum thereof unless required by governmental action or franchise agreement.

33) <u>FORCE MAJEURE</u>. Whenever a period of time is prescribed for the taking of any action by either party, that party shall not be liable or responsible for, and there shall be excluded from the computation of such period of time, any delays due to strikes, riots, acts of God, shortages of labor or materials, war, governmental laws, regulations or restrictions, including governmental orders, or any other cause whatsoever beyond the control of said party.

34) <u>TIME OF PERFORMANCE</u>. Except as expressly otherwise provided, with respect to all required acts of Lessee, time is of the essence of this Agreement. Lessee agrees to complete and finalize all construction and improvements to the Property no later than August 2024 or in accordance with section 9(A). Failure to complete and finalize all construction and improvements pursuant to the terms of this Agreement shall constitute a default under this Agreement by Lessee subject to Section 28 of this Agreement.

35) <u>TRANSFERS BY COUNTY</u>. County shall have the right to transfer and assign, in whole or in part, all its rights and obligations hereunder and in the Property referred to in this Agreement, and in such event and upon such transfer, County shall be released from any further obligations hereunder, and Lessee agrees to look solely to such successor in interest of County for the performance of such obligations.

36) <u>COMMISSIONS</u>. Lessee indemnifies and holds County harmless against any loss, claim, expense or liability with respect to any commissions or brokerage fees claimed on account of the execution and/or renewal of this Agreement.

37) <u>ENTIRE AGREEMENT</u>. This Agreement embodies the entire agreement between County and Lessee with relation to the contemplated transaction, and there have been and are no covenants, agreements, representations, warranties, or restrictions between County and Lessee with regard to this Agreement other than those specifically set forth in this Agreement.

38) <u>COMMENCEMENT OF OPERATIONS.</u> The commencement of operations on the Property by Lessee shall constitute the acknowledgment and agreement of Lessee that Lessee is fully familiar with the physical condition of the Property, and that Lessee has accepted the same in good order

and condition, and that the Property complies in all respects with the requirements of this Agreement and is suitable for the purposes for which the Property is leased. In that regard, County disclaims, and Lessee waives, any express or implied warranty of suitability with respect to the Property and any express or implied warranty of fitness for a particular purpose.

39) <u>NO PARTNERSHIP</u>. Nothing in this Agreement shall be construed to create a partnership or joint venture between County and Lessee or any other relationship other than as County and Lessee; nor shall Lessee in any manner act or indicate to any third party that it is acting as agent of County.

40) <u>CALENDAR DAYS.</u> All time periods and days referred to in this Agreement shall mean calendar days and not business days, unless specifically written as business days.

41) <u>TITLE AND AUTHORITY.</u> County and Lessee each warrant to the other that it has full right, power and authority to execute this Agreement. County further warrants that it has no knowledge that this Agreement will violate any existing covenant, condition, or agreement affecting the Property.

The parties, as duly authorized to do so, have executed this Agreement as of the date first written above.

COUNTY: County of Solano, a political subdivision of the State of California

LESSEE:

BY:

BY:

Birgitta E. Corsello County Administrator Celia Esposito-Noy, Ed.D. Superintendent – President Solano Community College

APPROVED AS TO FORM:

County Counsel

Solano Comm. Coll./Nut Tree Ground Lease Agmt. August 25, 2020 12 of 23

EXHIBIT A Legal Description and Plat Map

ALL THAT CERTAIN REAL PROPERTY SITUATE IN THE CITY OF VACAVILLE, COUNTY OFSOLANO BEING A LEASE AGREEMENT AREA OF THE LANDS OF SOLANO COUNTY (NUT TREE AIRPORT) AS SHOWN ON THAT CERTAIN MAP ENTITLED "RECORD OF SURVEY NUT TREE AIRPORT" RECORDED IN BOOK 12 OF SURVEYS, PAGE 80, (12 OS 80) SOLANO COUNTY RECORDS MORE PARTICULARLY DESCRIBED AS FOLLOWS:

COMMENCING FROM THE INTERSECTION OF TWO COURSES SHOWN AS "S37°59"E 955.46 AND S23°18'10"E 593.77' " ON SAID 12 OS 80; THENCE SOUTH 71°34'39" WEST, A DISTANCE OF 15.01 FEET TO THE POINT OF BEGINNING;

THENCE NORTH 33°43'57" EAST, A DISTANCE OF 334.31 FEET;

THENCE SOUTH 56°16'03" EAST, A DISTANCE OF 137.22 FEET;

THENCE SOUTH 33°43'57" WEST, A DISTANCE OF 334.31 FEET;

THENCE NORTH 56°16'03" WEST, A DISTANCE OF 137.22 FEET TO THE POINT OF BEGINNING

SAID LEASE AGREEMENT AREA CONTAINING 45,875 SQUARE FEET (1.05 ACRES) MORE OR LESS

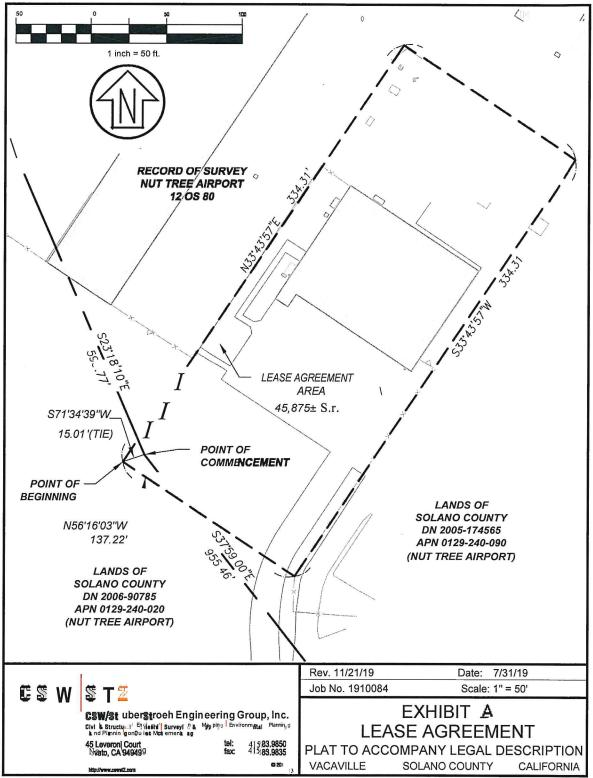
THE BASIS OF BEARINGS FOR THIS DESCRIPTION IS THAT CERTAIN MAP ENTITLED "RECORD OF SURVEY NUT TREE AIRPORT" RECORDED IN BOOK 12 OF SURVEYS, PAGE 80, (12 OS 80) SOLANO COUNTY RECORDS

THE ABOVE DESCRIPTION IS INTENDED TO DESCRIBE AN AREA FOR LEASE AGREEMENT PURPOSES ONLY. IT IS NOT INTENDED TO CREATE A SUBDIVISION OF LAND. NO GAPS NOR GORES ARE INTENDED TO BE CREATRED WHERE RECORD INFORMATION MAY BE IN CONFLICT

PREPARED BY CSW/STUBER-STROEH ENGINEERING GROUP, INC.

JOSH WOELBING P.L.S # 9387





P: Projects/1910084 SCCD Aeronautics Facility Survey Services/DWG/Lease Agreement Legal and Plat/EXHIBIT B PLAT.dwg 11/21/2019 - 05:55 PM woeji 1:1

CSW ST2 FERENCESCON REPEACEMENT Representations Content Representations Repres	10 D(318/HCL	Present the burget of the burg	Sheet Control Control
SITE	2	ACILITIT MAP Solution Solution and a perfection and perfection and perfection	
EXHBIT E Parking Lot and Sever Line Plans PARKING LOT IMPROVEMENT PLANS FOR	SOLANO COMMUNITY COLLEGE VACAVILLE, CALIFORNIA	Minimum	BASIS OF TOPOGRAPHY Terediver enow was preference by field barry VERTICAL DATUM VERTICAL DATUM PORIZONTAL DATUM PORIZONTAL DATUM

8
ε.
2
2
3.
2
5
5
ê
*
2
3
2
Ű.
÷ 1
Ē
5
22
30

GENERAL NOTES

Carlinstine distant Indianating Pray, Ins. Alarge (201 L. (1988) Real Distant Indiana Description August Institution Last Praint Last Praint

CSW ST2

Is confract/ressult. CountY-FuLtV With His Riculate/Brint's of Addient Land, DARS, Addientos DARS, Addientos DARS, Addientos El Feant/Fanct Land, Marticarta G. Denardo of Substanticar Constribution to Addient G. Denardo of Substanticar Dark Landau Addient Richt of Reje Roban Kaukurator Prestessionau Addient Richt of Reje Roban Kaukurator Nacuraticar Addient Scholarish Prestessionau Addient Richt of Reje Roban Kaukurator Rucht Reference Registry (Light) Prestessionau Addient Registry (Light) Addient Scholarish Prestessionau Addient Registry (Light) Addient Scholarish Prestessionau Addient Registry (Light) Addient Registry (Light) International Contraduction Registry (Light) Presentationau Contraduction Registry (Light) Presentationau Addient Registry (Li
OTHER GOVERNING JURISDICTION OF ANY DISCOVERIES.

21 PADLET CERTENANCAL INSTRUMENT AND BALLIE REFORMENT ADDECT CERTENANCAL INSTRUM. RAND BALLIE BINCANDA ADDECT CERTENANCAL INSTRUM. INSTRUM SAND INST ADD GNUBBAN, TREE REIOWU, REIKENAL GNUDAN GATTER ADD GNUBBAN, TREE REIOWU, REIKENAL GNUDAN GATTER CONSTRUMENT AND ADDECUM. REIKENAL GNUDAN GATTER CONSTRUMENT AND ADDECUM. REIKENAL GNUDA CONSTRUMENT AND ADDECUM. REIKENAL GNUDA CONSTRUMENT AND ADDECUM. REIKENAL GNUDA ADDECT CONVENTION OF SIGN AND ADDECUMANCAL PLEDERM MACHTONIA STOCKUMA ADDECUMANCAL PLEDERM MACHTONIA STOCKUMA ADD ADDECT CONVENTION OF SIGN AS RECOLMEND AD INTUTIV POLICIES AND ADDECUMANCAL TO BUL BUCANTION OF REIKEN STOCKUMA ADDITION ADDITIONAL ADDITIO 31 IDE RECHOSE OLI TABUCUM PER KARALELO CA PAGLO ENECTION 21 IDE SATISACTION G'HE COMPTUT ENTY IONNE BOARE STRETT REPORT STERCAMONS MALE CONTRUCTOR BOARE STRETT REPORT OF TRECHONS OF THE CONTRUCTOR STARES STRETT REPORT OF TRECHONS OF THE CONTRUCTOR OF CON-BOARESCENT OF TRECHONS OF TRECHONS OF CONTRUCTOR ENDINESTICATION TO RECHONS OF TRECHONS OF TRECHOSE DAMAGEMENT OF TRECHONS OF TRECHONS OF CONTRUCTOR DAMAGEMENT OF TRECHONS OF TRECHONS OF TRECHOSE DAMAGEMENT OF TRECHONS OF TRECHONS OF TRECHONS OF TRECHONS DAMAGEMENT OF TRECHONS OF TRECHONS OF TRECHONS OF TRECHONS DAMAGEMENT OF TRECHONS OF TRECHONS OF TRECHONS OF TRECHONS DAMAGEMENT OF TRECHONS OF TRECHONS OF TRECHONS OF TRECHONS OF TRACTOR TRECHONS OF TRECHONS OF TRECHONS OF TRECHONS OF TRACTOR TRECHONS OF TRECHONS OF TRECHONS OF TRECHONS OF TRACTOR TRECHONS OF TRECHONS OF TRECHONS OF TRECHONS OF TRACTOR TRECHONS OF TRECHONS OF TRECHONS OF TRECHONS OF TRACTOR TRECHONS OF TRECHONS OF TRECHONS OF TRECHONS OF TRACTOR TRECHONS OF TRECHONS OF TRECHONS OF TRECHONS OF TRECHONS OF TRACTOR TRECHONS OF TRECHONS OF TRECHONS OF TRACTOR TRECHONS OF TRACTOR TRECHONS OF TRECHONS OF TRACTOR TRACTOR TRECHONS OF TRACTOR TRACTOR TRACTOR TRECHONS OF TRACTOR TRACTOR TRACTOR TRECHONS OF TRACTOR J. Uniting, S. Boyko, Korken, K. M. Mukaf, F. Gaseb, D. K. M. Sandar, S. S. Sandar, S. S. Sandar, S. S. Sandar, Sanda IT SHALL BE THE PAYING CONTRACTOR'S REBPOYSBULTY 1 SUBJACK SUBJACK SOFTWEET SOFTWEET SOFTWEET SOFTWAE SUBJACK SUBJACK SOFTWEET SOFTWEET SOFTWAET SOFTWAET SUBJACK SOFTWEET SOFTWEET SOFTWEET SOFTWAET PAYS AND SOFTWEET SOFT 32 THE CONTRACTOR SHALL OBTAIN AN O S HA PERMIT FROM INCUSTRIAL SHETT PRIOT OT THE CONSTRUCTION OF TRE ARE 5' OR DEEPER ALL THENCHES 5' IN OPTH OR GREAT BRACED ACCORDING TO STATE LAW. 36. DIMENSIONS TO PIPELINES ARE TO CENTERUNE UNLESS O IRRIGATION IMPROVEMENTS ARE TO BE INSTALLED ACCORI BY IRRIGATION LINES SHOWN ON ANY OTHER S PURPOSES ONLY. AMERICAN PEOPLES IN THE PAST. THE PRENETORIC AND BRIDG CULTURAL OCCUPATION BY MINTE AMERICANSING PROPE, AS WELL AS SOLI DISCOLORATION SHELL, ANMAL I ASHY AREAS, AND BAKED OR VITRIFED CLAYS 22 IF. AT ANY TIME DURING GRADING OFERATIONS, ANY UNFA CONDITIONS ARE ENCOUNTERED, GRADING IN THAT AREA CORRECTIVE MEASURES ARE OBTAINED 23 ALL DEBRS, EXCESS, AND FOREIGN MATERIAL SHALL BEF DISPOSED of A TAPPROVED DISPOSED THE CON CONTRACTOR SHALL OBTIAN INCESSARY FERMITS FOR T MATERIAL TO AND FROM THE SITE MATERIAL TO AND FROM THE SITE ALL FILL SOILS OR SOILS DISTURBED OR OVER-EXCAVATE BE COMPACTED PER THE REQUIREMENTS OF THE SOIL RE MAXIMUM DENSITY AS DETERMINED BY A S T M. SOIL COMI 28 ALL RAMPS AND OTHER ACCESSIBILITY ACCOMMODATION THE CURRENT STANDARDS UNCER THE ANERICANS WITH CONTRACTOR SMALL NOTHEY THE CIVIL ENGINEER IF ANY NOT CONSISTENT WITH THE STANDARDS ALL STREETS SHALL BE SWEPT AND KEPT CLEAN AT THE COMPLY WITH ALL APPLICABLE RWOCB REQUIREMENTS F PROJECT WORK ALL WATER LINES SHALL BE INSTALLED WITH 35" MINIMUM FINISHED GRADE, UNLESS OTHERMISE NOTED. 25 ALL GRADED BANK TOPS AND TOES SHALL BE ROUNDED 26 THE PROPOSED GRADE AS SHOWN IN THE DRAWINGS IS ROUGH GRADE. THE CONTRACTORS IN ALL DE RESPONSI THCONNESS OF THEI OP SECTIONS FOALDWLY, CONCRE-THE ROUCH GRADE ELEVATION THE CONTRACTOR IS R ADJUSTMENTS TO ACCOMMODATE FRENCH, GRADE ADJUSTMENTS TO ACCOMMODATE FRENCH, GRADE DRECTED BY THE GROOTENWALE PROVIDE DRECTED BY THE GROOTENWALE PROVIDE ADJUSTMENTS TO ACCOMMODATE TRENCH, GRADE DRECTED BY THE GROOTENWALE PROVIDE ADJUSTMENTS TO ACCOMMODATE TRENCH, GRADE ADJUSTMENTS TO ACCOMMODATE TRENCH ADJUST ADJUS 27 STRAGHT GRADE SHALL BE MAINTAINED BETWEEN CON UNLESS OTHERWISE SHOWN ON THE PLANS 30. CONTRACTOR SHALL OBTAIN ALL REQUIRED PERMITS. APPROPRIATE JURISDICTIONAL AGENCIES FOR DISCH BE NECESSARY TO ACCOMPLISH WORK SHOWN ON TH THE CONTRACTOR SHALL CONTACT UNDERGROUND (MINIMUM OF 48 HOURS PRIOR TO EXCAVATION 24 31 33 2 37. 38 SIGNIFICANT PREHISTORIC CULTURAL RESOURCES ARE DEFINED AS HUMAN BURIAS. FEATURES OR OTHER CLUSTERING OF FINDS MADE, MODIFIED OR USED BY NATIVE

GRADING QUANTITIES	CUT CUBIC VARDS FILL CUBIC VARDS NET CUBIC VARDS	 Reported Privan Gavder (a DErhike DA at The FINAL GAVDE AS INDEX/FED ON THE GRADING PUX. The Eventhmoder Guaintifies AbOVE HWVE BEEN ADJUSTED TO ACCOUNT FAG INDEX TO BOMERIEs REST IN SLIT STATE AND AN EMPERATING TO ACCOUNT FAG MANTIFIES AMER SUB RETAILT TRATE THAT THE ADVECT A DO NOT A PAGEMIA HINDES GUARTIFIES AMER SUB RETAIL THAT THAT THAT THAT THAT THAT APPEND HIND TO A DOINT A PAGEMIA HINDES. 	AND VEA VERAS, DELETE THIS SENTENCE] A. THICKNESS OF THE PAVEMENT SECTION B. 3LABS	 C. FODINGS D. FRENCH SPOLS D. TERNICA SPOLS D. TERNICA AND GRUDBIND INCLUDING REMOVAL OF EXISTING PAVEMENT SECTIONS C. CLEARING AND GRUDBING INCLUDING REMOVAL OF EXISTING PAVEMENT SECTIONS F. BULGING OR SHIRKLOLE F. BULGING OR SHIRKLOLE 	 OVER-EXCAVATION AND RE-COMPACTION H. TOPSOIL H. TOPSOIL J. THE EVENT-MYOON QUANTITIES ABOVE HAVE NOT BEEN ADJUSTED TO ACCOUNT FOR 		OR UNACEPTALE SOLS F. BULKNO OR SHRINKAGE O. OFFR.EKAVTION AND RE-COURACTON H. TO'SOLL	 CONSTRUCTION METHODS THE CONTRACTOR SHULL RELY ON THEIR EARTHMORK ESTIMATES FOR BITCHWAR PLIPPAGES 		5 THE EARTHYORK QUANTITIES ABOVE ARE FOR PERMIT PURPOSES ONLY. NOTE TO ENDIRER: REMOVE THE ABOVE NOTE FOR PUBLIC WORKS PROJECTS, AND DELETE THE SENTENCEI	SLIDVEV NOTES	CONVELTING LES Existing Topography shown hereon was taken from a survey performed by	DATED	3 THE PRIVARY BENCHMARK FOR THIS PROJECT IS LOCATED AT WITH AN ELEVATION OF	4 ELEVATIONS SHOWN ARE ENSED ON THEELEVATION DATUM							
39 THRUST BLOCKS SHALL BE INSTALLED AT WATERLINE HORIZONTAL AND VERTICAL BENDS, TEES CAPPED ENDS AND REDUCERS ACCORDING TO THE DETAILS FRONDED ON THESE PLANS.	40 ALI VETAL PRES AND PRE FITTINGS (F.G., VALVES, BOLTS, FANGE, DWITS, JONT HARNESSES, FLEXIBLE COJPLINGS, [F.O. JSHALL BE PROTECTED AGAINST CORROSION PER PRE RECOMMENTIONS IN THE	 WANNOLE FRAMES AND COVERS AND ALL OTHER UTLIFY FRAMES AND COVERS LOCATED WITTER PAYED AND SUBJECT THE REVIGATOR THIS PROVING BUT ALL ADDRS WITTER PAYED AND SUBJECT AND ALL OTHER OPERATION IN A REVIEW OF STORED SUBJECT WITTER DATE DAVID PRES SLOPES AND DISTANCES SHOWN WIT ANS REFERANTING EXERCIDE TO A PRES SLOPES AND DISTANCES SHOWN WIT ANS REFERANTING EXERCIDE TO A PRES SLOPES AND DISTANCES SHOWN WIT ANS REFERANTING EXERCIDE TO A PRES SLOPES AND DISTANCES SHOWN WIT ANS REFERANTING EXERCIDES TO A PRES SLOPES AND DISTANCES SHOWN WIT ANS REFERANTING EXERCIDES TO A PRES SLOPES AND DISTANCES SHOWN WIT ANS REFERANTING FRAMES TO A PRES SLOPES AND DISTANCES SHOWN WIT ANS REFERANTING FRAMES TO A PRES SLOPES AND DISTANCES AND DISTANCES AND DISTANCES TO A PRES SLOPES AND DISTANCES AND DISTANCES AND DISTANCES AND DISTANCES AND A PRES AND DISTANCES AND DISTANCES AND DISTANCES AND DISTANCES AND A PRES SLOPES AND DISTANCES AND DISTANCES AND DISTANCES AND DISTANCES AND A PRES SLOPES AND DISTANCES AND DISTANCES AND DISTANCES AND DISTANCES AND A PRES SLOPES AND DISTANCES AND DISTANCE		44 THE CONTRACTOR SHALL NOTEY THE JUST APPROPRIATE AGENCY FOR REWER INVEDIATELY OF ANY CONFLICT BETWEEN SAVE OF THE UNDERGROUND FACUTIES SUBJURY TESTING, AND TELENSING OF SEVER FACUTIES WILL BE REQURED FROM TO ACCENTANCE TESTING.	NOT CHART OF MOMERA CHECK THIS REQUIREMENT AND REVISE / DELETE ARE REQUIRED: NOTE TO MOMERA CHECK THIS REQUIREMENT AND REVISE / DELETE ARE REQUIRED: DELETE MAN SUFFICIENCE STATIONS AND OFFSETS ARE TO THE CENTER OF STRUCTURE AT THE FACE OF CURB		45 UPM CONFIDENCE THE REPORT AND PRIOR ID ADCOMMENDEDUCT COMMENTION ALL STORM OBANURES TRIMETER NUMETER OF LUNCER MICHANKE REPORTED TO THIS PROJECT, SMULE FTLANED ADVA WOED OF THE RECORDING SMULE DEDURED TO THE COMMIT CITY TRANSIE DATE MICHANE REPORTING DESTRUCTIONS SMULE FERIOR DATE WITH DATE DATE DATE DATE TO DESTRUCTIONS SMULE FERIOR DATE DATE DATE DATE DATE DATE DATE DATE DATE DATE DATE DATE DATE DATE DATE	NEYNEL OF BOURDER: REAVEN OF HE COUNTY FULLY FORM PAGINEER DOTE TO BOUREER: REMOVE THIS NOTE IF NO PUBLIC STORM DRAIN LINES INSTALLED; DELETE THIS SENTENCE	43 ALL CATCH RAINS AND OTHER CONCRETE SIGNLI DRAIN INLET SHALL HAVE THE STANDARD COMMYL OFFLY TOWN STEACH, APPLIED TO THE CONCRETE ON TO PC OF STANDARD COMMYL OFFLY TOWN THAN DAWPING IS NOT ALLOVED.		51. CONTRACTOR SHALL NOTIFY COUNTY / CITY / TOWN ENSINEER 48 HOURS PRIOR TO ANY NEED FOR FORMWORK REVIEW AND APPROVAL.	52 CONTRACTOR SHALL PERFORM WATER TESTS AT ALL GUTTERS LESS THAN 1% SLOPE AND AT SADS	53 ASPWLT PAVEMENT SHALL BE CONSTRUCTED IN AT LEAST TWO LIFTS, AND THE SECOND LIFT SHALL BE AMMIANNO FE TACHESE MOST SHALL BE PREAD ONLY PATER THE CONSTRUCTION OF STITE LIMPOVENENTS AND BULLIONS CONSTRUCTION HAVE BEEN	SUBSTATIALT CONFLETES THE FIAUL PARKENT SUBSTACE SUALL BE FREE OF COLOGES. PATCHES, OR OTHER DEFECTS TO THE SATISFACTION OF THE COUNTY I CITY / TOWN ENGINEER PRIOR TO ACCEPTANCE OF SITE IMPROVEMENTS.	4. A C STRETAN OPINGWAY RETACTURAL SECTOR SEE APPONDENT CONF "EACT STRETONS WILL BE DETENDING SECTOR AND ADDRESS ARE APPONDENT CONF." TO ADDRESS AND ADDRESS AND ADDRESS AND ADDRESS ADDRESS AND ADDRESS AND ADDRESS AND ADDRESS AND ADDRESS AND ADDRESS AND ADDRESS ADDRESS AND ADDRESS ADDRESS AND ADDRESS AND ADDRESS AND ADDRESS AND ADDRESS ADDRESS ADDRESS ADDRESS AND ADDRESS AND ADDRESS AND ADDRESS AND ADDRESS ADDRESS ADDRESS ADDRESS AND ADDRESS AND ADDRESS AND ADDRESS AND ADDRESS ADDRESS ADDRESS ADDRESS AND ADDRESS ADDRESS AND ADDRESS AND ADDRESS AND ADDRESS ADDRESS ADDRESS ADDRESS ADDRESS AND ADDRESS AND ADDRESS AND ADDRESS AND ADDRESS ADDRESS ADDRESS ADDRESS ADDRESS AND ADDRESS AND ADDRESS AND ADDRESS AND ADDRESS ADDRESS ADDRESS AND ADDRESS ADDRESS ADDRESS ADDRESS ADDRESS AND ADDRESS AD	35 TREE PROTECTION FERCING BALL BE PLCED ONE FOR DEFORD DEPLNE OR AS TREE PROTECTION FERCING BALL BE PLCED ONE FOR DEPLNE OR AS FERCING AND TO TREE CARLENT AND TRANSMOSTIC MARK DEPLNE OF BALONA AND CONTRECTION TO OCCUR. IN NOTALE SHALL FERCING BE PLCET CARRE THAN FEET TO THE TREE CHART FIELD CARLENT FOR TO PRODE PERTANNO VILLE REACO MART FIELT TO THE REFERENCE OF AND TRANSMOSTIC AND TREE REACO MART FIELD TO THE REFERENCE OF AND TRANSMOSTIC AND TREE REACO MART FIELD TO THE REFERENCE OF AND TRANSMOSTIC AND TREE REACO MART FIELD TO THE REFERENCE OF AND TRANSMOSTIC AND TREE REACO MART FIELD TO THE REFERENCE OF AND TRANSMOSTIC AND TREE REACO MART FIELD TO THE REFERENCE OF AND TRANSMOSTIC AND TREE REACO MART FIELD TO THE REFERENCE OF AND TRANSMOSTIC AND TREE REACO MART FIELD TO THE REFERENCE OF AND TRANSMOSTIC AND TREE REACO MART FIELD TO THE REFERENCE OF AND TRANSMOSTIC AND TREE REACO MART FIELD TO THE REFERENCE OF AND TRANSMOSTIC AND TREE REACO MART FIELD TO THE REFERENCE OF AND TRANSMOSTIC AND TREE REACO MART FIELD TO THE REFERENCE OF AND TREE TO THE REFERENCE OF AND TREE REACO MART FIELD TO THE REFERENCE AND TREE TO THAT FIELD TO THE REFERENCE OF AND TREE REACO MART FIELD TO THE REFERENCE OF AND TREE TO THAT FIELD TO THE REACO MART FIELD TO THE REFERENCE OF AND TREE TO THAT FIELD TO THE REFERENCE OF AND THAT FIELD TO THE FIELD TO THAT FI	HEALINES SLOF AS IRRIGATION CHIPPED BARK MULCHES, AND SCHRIFTALTON OF THE SOL USFINES, THER CONSTRUCTION MAY HELP TO PARTIALLY COMPENSATE FOR SWE FORM OF CONSTRUCTION MIRACT, AND SHOULD BE UTUZED FER ARBORRTS RECOMMENDATIONS	56 THE LANDSCAPE ARCHITECT AND ARBORIST SWALL BE NOTIFIED BY CONTRACTOR 44 HOURS AREAD OF GRONNS TO REVIEW THAT TREE PROTECTION WEAKINGS ARE ADCOUNTELY INSTALLED ADODITIONALLY THE ARBORIST SMALL BE PRESENT IMHEN AROUND WITHIN THE DRIPLINES OF TREES.	 TREES TO BE REMOVED OR RELOCATED ARE IDENTIFIED ON GRADING PLANS. SEE UNDSCOPE FUNGA MARGENTS TRECOLAMICULATIONS FOR RELOCATION PROCEDURES MAD TRAVILOCATIONS FOR TREES DENTIFIED AN RELOCATED. 	81 THE LOCATOR OF EVENDS STORNOW THE GRAVING MAY ON LOPERTERT IT REACUES CONTINNOVE THE REPORTING INVENCENT. IT THE STANDALLING IN CONTINUED THE DURDENS NOT LOCATIF THE RESELECTION OF THE REPORTING INVENCENT, REFER TO STANDADID EXTLUSI SHOW WITHIN THE DOWINGS OF APPROPRIATE ADSO- REPORTING TAXAS. NOTIFY THE ELAINEER, ARCHITECT, OWNER, OWNERS REPORTING TO THE REPORT OF A DATA TO THE REPORT OF A DATA REPORTING THAT IS NOT THE REPORT OF A DATA TO THE REPORT OF A DATA REPORT OF A DATA TO THE REPORT OF A DATA TO THE REPORT OF A DATA REPORT OF A DATA TO THE REPORT OF A DATA TO THE REPORT OF A DATA TO THE REPORT REPORT OF A DATA TO THE REPORT OF A DA		
PROTOHISTORIC INDICATORS OF JUDE ARTIFACTS AND HUMAN BONE, SANDSTONE COBBLES,	RICT SUPERVISION OF THE SFORMANCE WITH THE SITE INCLUDE DEMOLITION, CLEARING	TRESSAM, KEYWAYS AREAS, CUTTING HICH AREAS AND EAS AND STRETES HUUL ROAD E TO A TOLERANCE OF 4 01 FEET ATE UTIUTY SPOUS, HAULING ATE UTIUTY SPOUS, HAULING THE SITE AND BAUANCE THE SITE AND	VORABLE GEOLOGICAL WILL STOP UNTIL APPROVED	EMOVED FROM THE SITE AND FRACTOR'S EXPENSE THE GE TRANSPORTATION OF	DURING CONSTRUCTION SHALL PORT BUT NOT LESS THAN 90%	HE FINISH GRADE AND NOT THE E TO ACCOMMODATE FOR THE E TO ACCOMMODATE FOR THE E TO ASSUL ETO THO ARRYE AT SPONSIBLE FOR ANY ADDITIONAL	ON SPOILS, OR ITEMS AS NUR LINES AND SPOT ELEVATIONS	S ARE INTENDED TO COMPLY WITH DISABILITIES ACT. THE ROPOSED IMPROVEMENTS ARE	ND OF EACH DAY AND SHALL DR THE DURATION OF THE	UDING NPDES, FROM THE	E OF GROUNDWATER THAT MAY PLANS	ICE ALERT (800-227-2600) A	W THE CALIFORNIA DIVISION OF ENCHES OR EXCAVATIONS WHICH ER SHALL BE SHORED AND	TA THE EXISTENCE, LOCATION MATION SHOWN ON THESE PLANS ORD DATA NO REPRESENTATION	O UTILITY INFORMATION I II IS NAND DEPTHS BY POTHOLING OF PREGUNDIONARY MEASURES TO S NOT OF RECORD OR NOT S ROT OF RECORD OR NOT S RED IMMEDIATELY TO THE	IO RESTORE STREET AND DUTITIO CONSTRUCTION ALL STRUCTION SHALL BE REPARED TARQARD CONSTRUCTION FTHE COUNTY CITY / TOWN NTS OF THE ENCRACHMENT	EETS SHALL BE FULLY REPLACED INEER THE UMITS AND DETALS E IMPROVEMENT PLANS ANY D OR ESTABUSHED PRIOR TO	E COUNTY CITY / TOWN R THAT INCLUDES THE GRINDING EET WOTH WITHIN THE VICINITY EGRITY.	THERMISE NOTED DING TO THE PLANS PREPARED SHEETS ARE FOR VISUAL	JOVER FROM TOP OF PIPE TO		

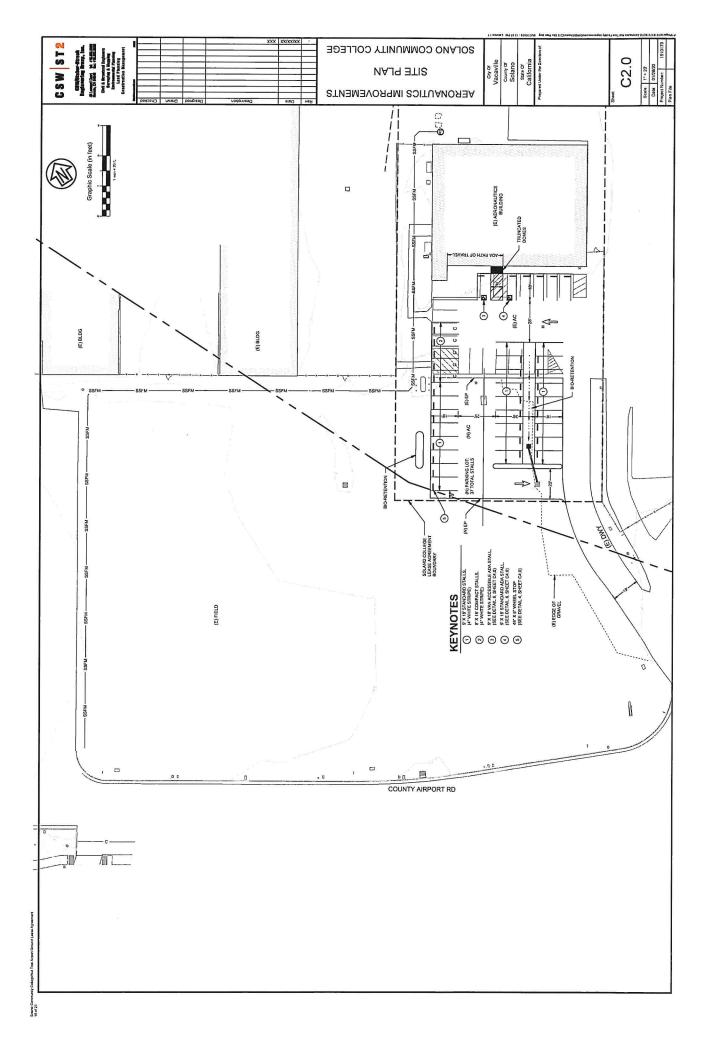
SOLANO COMMUNITY COLLEGE

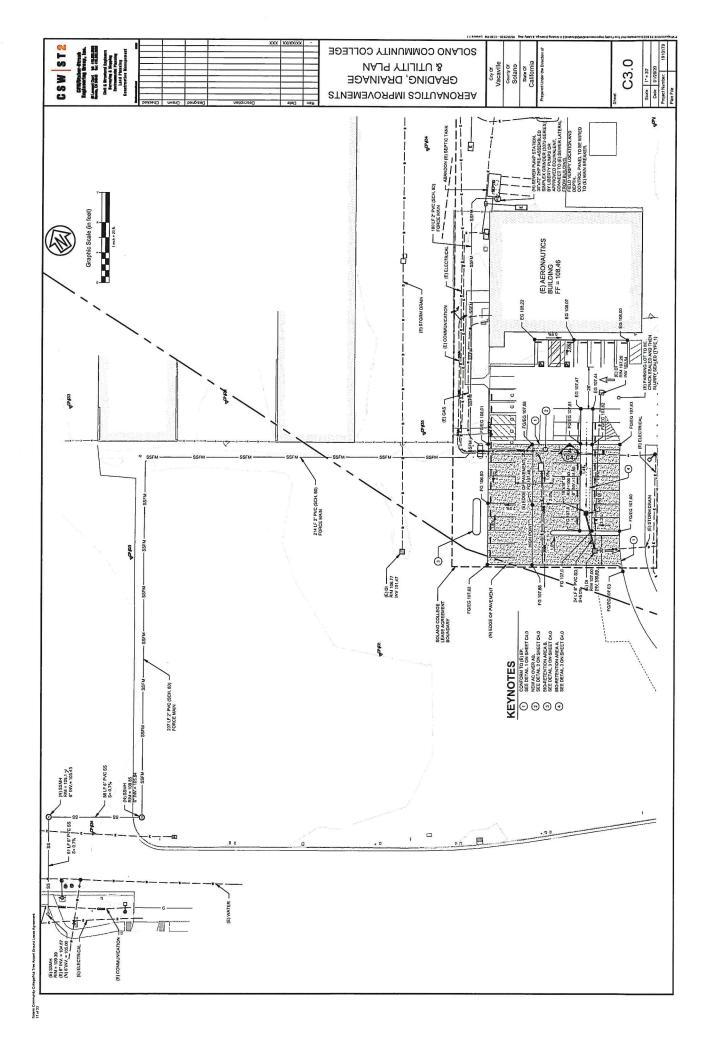
GENERAL NOTES АЕКОИАUTICS IMPROVEMENTS Cay of Vacaville County of Solano State of California Prepared Under the Directon

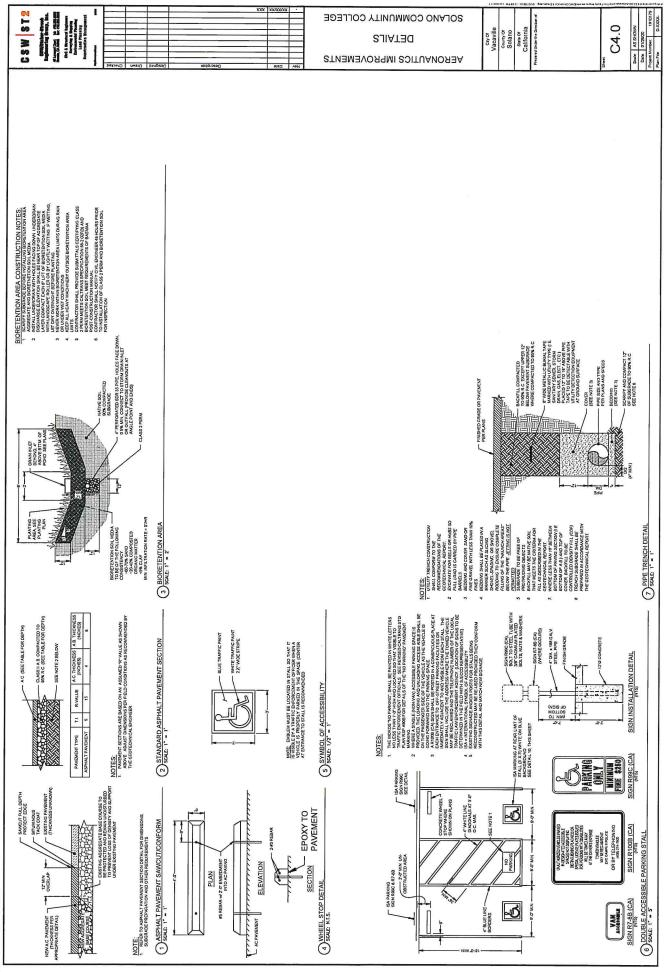
C1.1

8

Scale: NVA Date 01/28/20 Project Number Plan File








Solano Comm 16 of 23

-



SOLANO SOLANO Solano Commu


Nut Tree Airport Solano Community College - Aeronautics Program



Solano Community College/Nut Tree Airport Ground Lease Agreement 20 of 23



Nut Tree Airport Solano Community College - Aeronautics Program



Solano Comm. Coll./Nut Tree Ground Lease Agmt. August 25, 2020 21 of 23

EXHIBIT C Insurance Requirements

- A. Without limiting Contractor's obligation to indemnify County, Contractor must procure and maintain for the duration of the Contract insurance against claims for injuries to persons or damages to property which may arise from or in connection with the performance of the work under this Contract and the results of that work by Contractor, Contractor's agents, representatives, employees or subcontractors.
- B. Minimum Scope of Insurance Coverage must be at least as broad as:
 - (1) Insurance Services Office Commercial General Liability coverage (occurrence Form CG 00 01).
 - (2) Insurance Services Office Form Number CA 00 01 covering Automobile Liability, code1 (any auto).
 - (3) Workers' Compensation insurance as required by the State of California and Employer's Liability Insurance.
- C. Minimum Limits of Insurance Contractor must maintain limits no less than:

 (1) General Liability: (Including operations, products and completed operations.) 	\$5,000,000	per occurrence for bodily injury, personal injury and property damage. If Commercial General Liability insurance or other form with a general aggregate limit is used, either the general aggregate limit shall apply separately to this project/location or the general aggregate limit shall be twice the required occurrence limit.
(2) Automobile Liability:	\$5,000,000	per accident for bodily injury and property damage with an MCS-90 endorsement
(3) Workers' Compensation:	As required by	y the State of California.

(4) Pollution Legal Liability: \$5,000,000 per occurrence covering claims for on-site, under-site or off-site

Solano Comm. Coll./Nut Tree Ground Lease Agmt. August 25, 2020 22 of 23

> bodily injury and property damage as a result of pollution conditions arising out of its operations.

- D. If Contractor maintains higher limits than the minimums shown above, County is entitled to coverage for the higher limits maintained by Contractor.
- E. At the option of the County, Contractor shall provide a financial guarantee reasonably satisfactory to County guaranteeing payment of losses and related investigations, claim administration, and defense expenses.
- F. Other Insurance Provisions The general liability and automobile liability policies must contain, or be endorsed to contain, the following provisions:
 - (1) The County of Solano, its officers, officials, agents, employees, and volunteers must be included as additional insureds with respect to liability arising out of automobiles owned, leased, hired or borrowed by or on behalf of Contractor; and with respect to liability arising out of work or operations performed by or on behalf of Contractor including materials, parts or equipment furnished in connection with such work or operations. General Liability coverage shall be provided in the form of an Additional Insured endorsement (CG 20 10 11 85 or equivalent) to Contractor's insurance policy, or as a separate owner's policy. Automobile coverage shall include an MCS90 Endorsement and ISO Form CA 99 48 03 06 – Pollution Liability- Broadened Coverage for Covered Autos.
 - (2) For any claims related to work performed under this Contract, Contractor's insurance coverage must be primary insurance with respect to the County of Solano, its officers, officials, agents, employees, and volunteers. Any insurance or self-insurance maintained by County, its officers, officials, agents, employees, or volunteers is excess of Contractor's insurance and shall not contribute to it.
 - (3) Should any of the above-described policies (except for worker's compensation coverage) be cancelled prior to the policies' expiration date, Contractor agrees that notice of cancellation will be delivered in accordance with the policy provisions.
- G. Waiver of Subrogation
 - (1) Contractor agrees to waive subrogation which any insurer of Contractor may acquire from Contractor by virtue of the payment of any loss. Contractor agrees to obtain any endorsement that may be necessary to affect this waiver of subrogation.
 - (2) The Workers' Compensation policy must be endorsed with a waiver of subrogation in favor of County for all work performed by Contractor, its employees, agents and subcontractors.
- H. Acceptability of Insurers

Insurance is to be placed with insurers with a current A.M. Best's rating of no less than A:VII unless otherwise acceptable to County.

- I. Verification of Coverage
 - (1) Contractor must furnish County with original certificates and endorsements effecting coverage required by this Contract.
 - (2) The endorsements should be on forms provided by County or, if on other than County's forms, must conform to County's requirements and be acceptable to County.
 - (3) County must receive and approve all certificates and endorsements before work commences.
 - (4) However, failure to do so shall not operate as a waiver of these insurance requirements.
 - (5) County reserves the right to require complete, certified copies of all required insurance policies, including endorsements affecting the coverage required by these specifications at any time.